Exhibit J: On-Site Motorcoach Test Routes

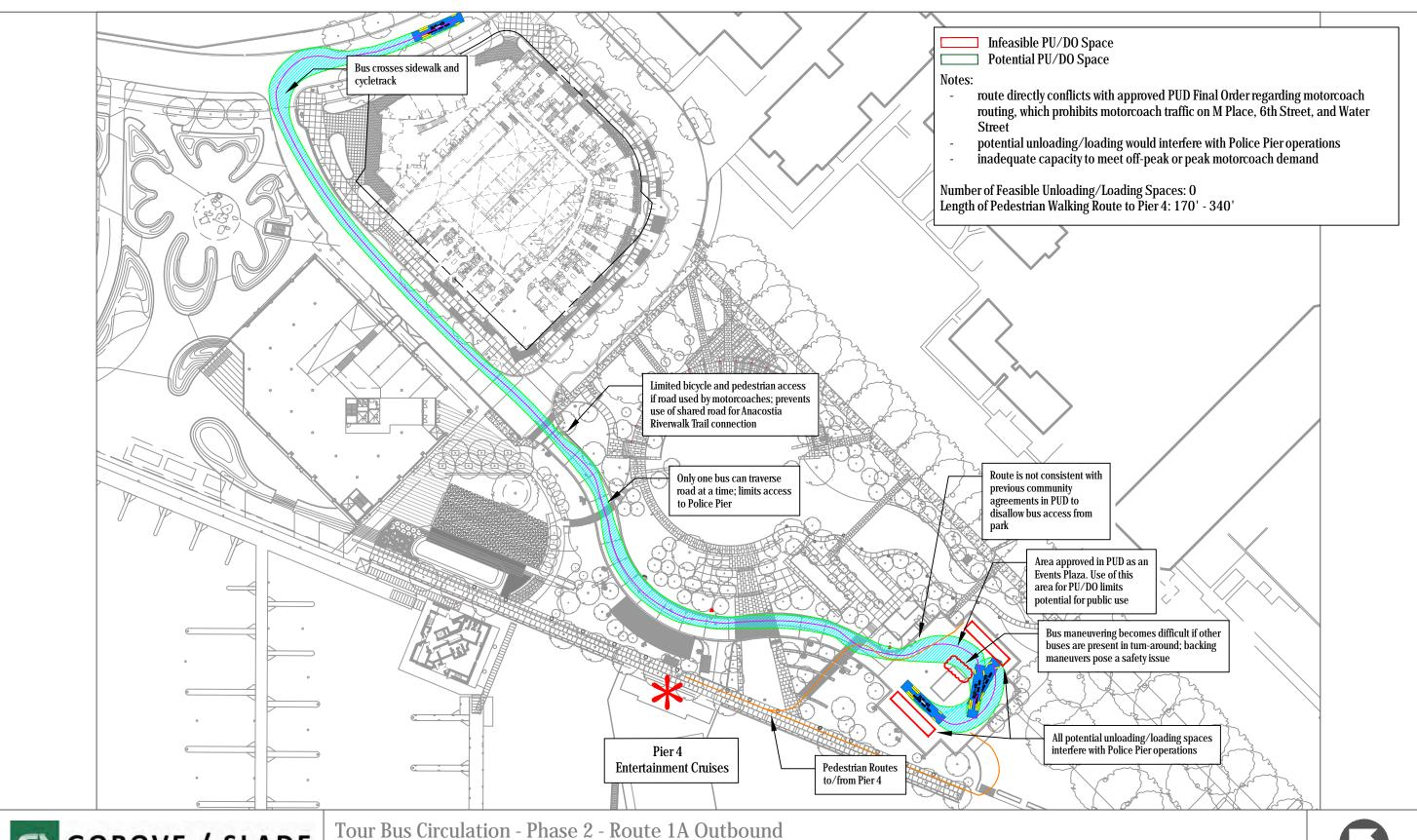
EXHIBIT J Infeasible PU/DO Space Potential PU/DO Space Bus crosses sidewalk and cycletrack Notes: route directly conflicts with approved PUD Final Order regarding motorcoach routing, which prohibits motorcoach traffic on M Place, 6th Street, and Water potential unloading/loading would interfere with Police Pier operations inadequate capacity to meet off-peak or peak motorcoach demand Number of Feasible Unloading/Loading Spaces : 0 Length of Pedestrian Walking Route to Pier 4: 170' - 340' Limited bicycle and pedestrian access if road used by motorcoaches; prevents use of shared road for Anacostia Riverwalk Trail connection Only one bus can traverse road at a time; limits access Route is not consistent with previous community agreements in PUD to disallow bus access from Area approved in PUD as an Events Plaza. Use of this area for PU/DO limits potential for public use All potential unloading/loading spaces interfere with Police Pier operations Pier 4 Pedestrian Routes **Entertainment Cruises** to/from Pier 4



Tour Bus Circulation - Phase 2 - Route 1A Inbound

The Wharf | Perkins Eastman Design Vehicle: AASHTO BUS-45



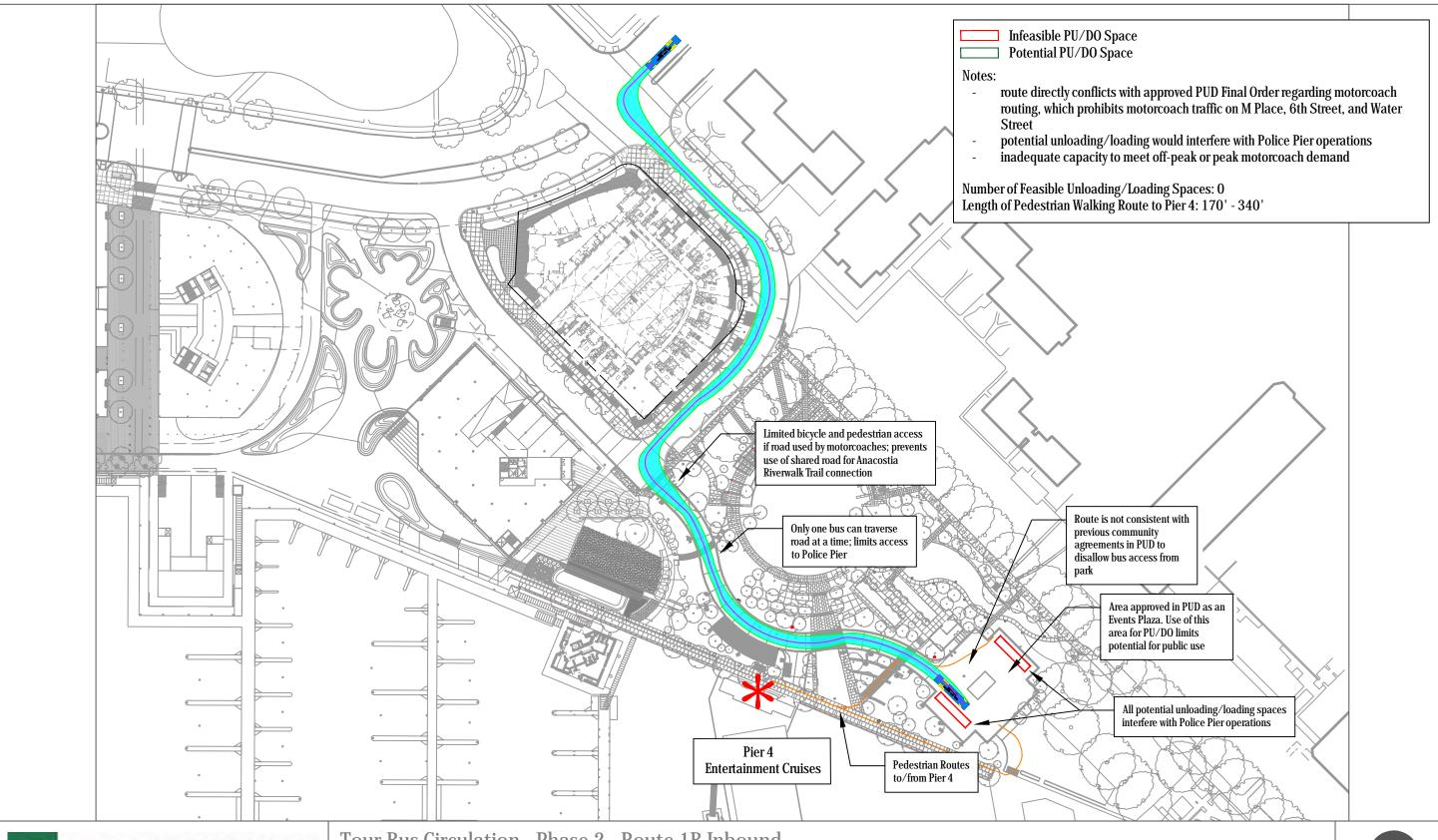


GOROVE / SLADE

Transportation Planners and Engineers

The Wharf | Perkins Eastman Design Vehicle: AASHTO BUS-45



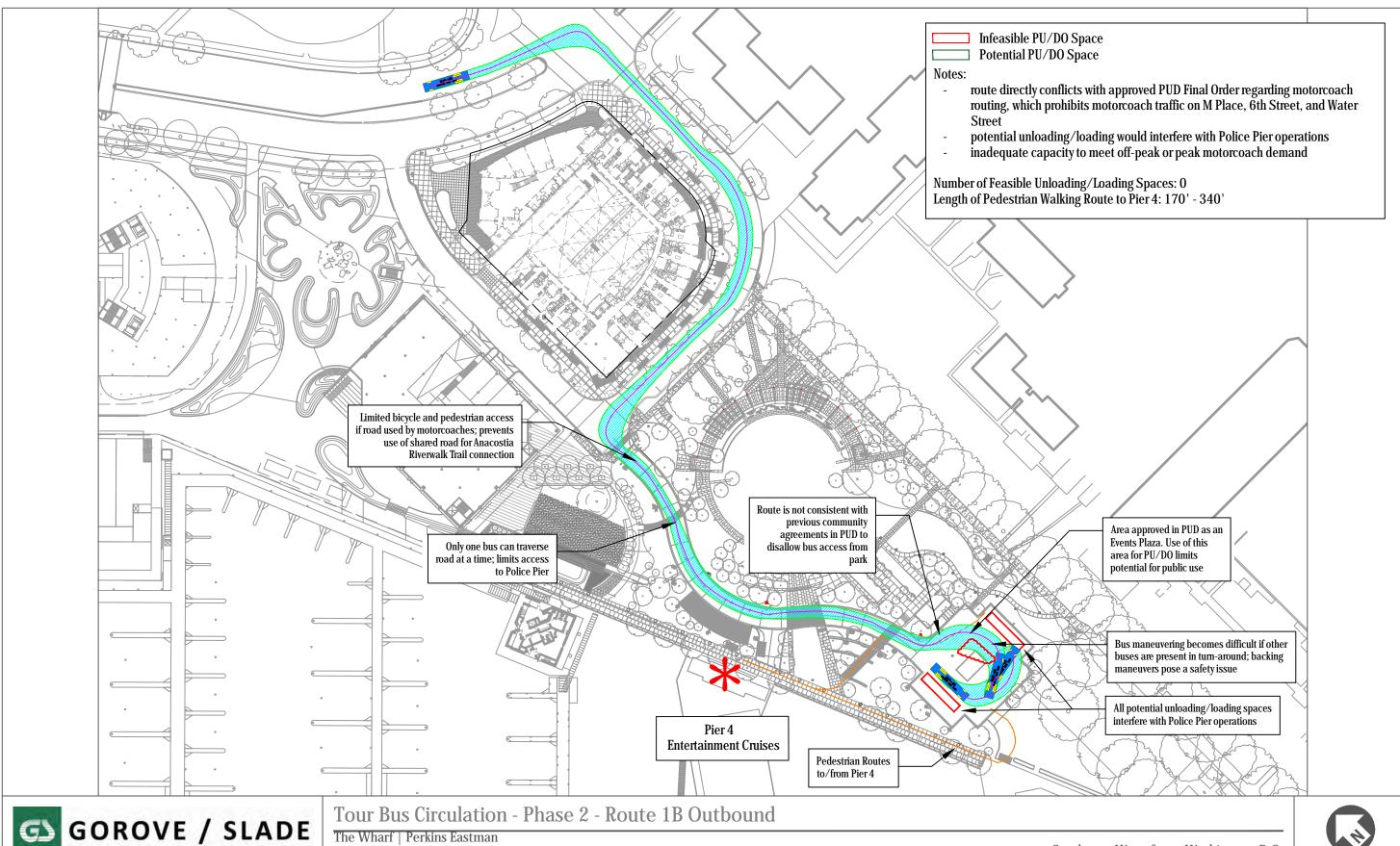




Tour Bus Circulation - Phase 2 - Route 1B Inbound

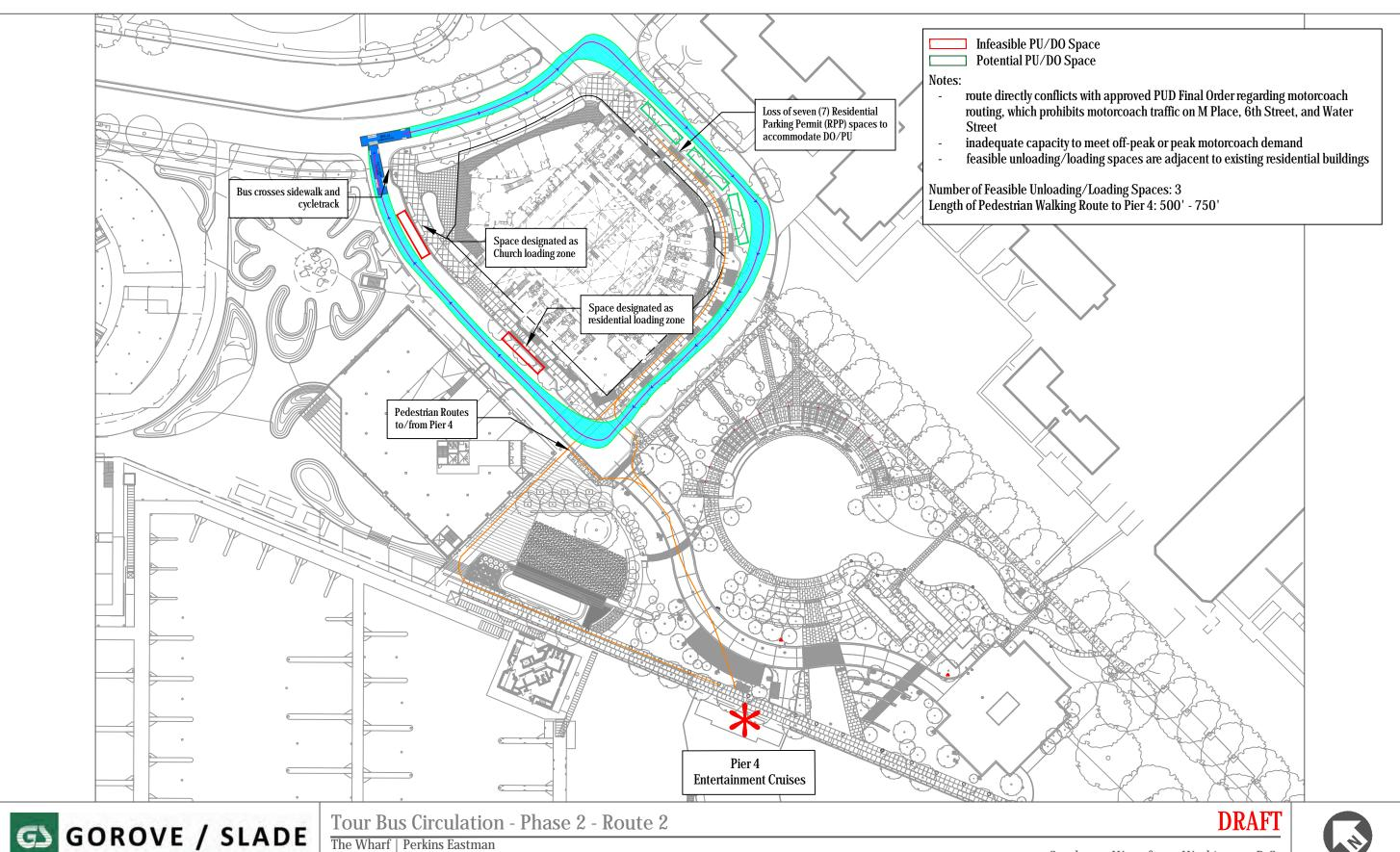
The Wharf | Perkins Eastman Design Vehicle: AASHTO BUS-45





NOTTO SCALE

Design Vehicle: AASHTO BUS-45



Design Vehicle: AASHTO BUS-45

7/19/2017

Transportation Planners and Engineers

NOTTO SCALE